



Forestland Steward is a joint project of the CA Dept of Forestry and Fire Protection (CAL FIRE), Placer County Resource Conservation District, UC Cooperative Extension, and USDA Forest Service to provide information on the stewardship of private forestlands in California.

California Forest Stewardship Program P.O. Box 944246 Sacramento, CA 94244 Fax (916) 653-8957 ceres.ca.gov/foreststeward

#### **Editorial Committee**

Jeff Calvert, CAL FIRE Rick Gruen, Placer Co. RCD Jane La Boa, SAF Yana Valachovic, UC

Editor

Laurie Litman, InfoWright

Governor

Jerry Brown

Secretary for Resources

Natural Resources Agency
John Laird

CAL FIRE Director Ken Pimlott

Forestland Steward was produced under a grant from USDA Forest Service. In accordance with Federal law and U.S. Department of Agriculture policy, this institution is prohibited from discriminating on the basis of race, color, national origin, sex, age or disability.

The ideas contained in this newsletter are meant as general information and opinion, not management prescription. Consult a Registered Professional Forester or a qualified technical advisor (see page 10) for management advice specific to your needs.



## More than pretty flowers

Meadows are magical places. Visit one in the spring and you will be dazzled by the delicate colorful flowers and the symphony of insects working them for pollen and nectar. The sights, sounds, and smells make it a place of fairytale dreams and idyllic memories.

But the real magic is less poetic. It is found in a meadow's complex hydrology and ecology, and in the amazing benefits provided by these beautiful fragile ecosystems.

Much of our clean water originates from mountain meadows (*see illustration below*). A healthy meadow is often compared to a sponge. It is able to absorb vast amounts of water and then release it slowly, extending flow later in the season.

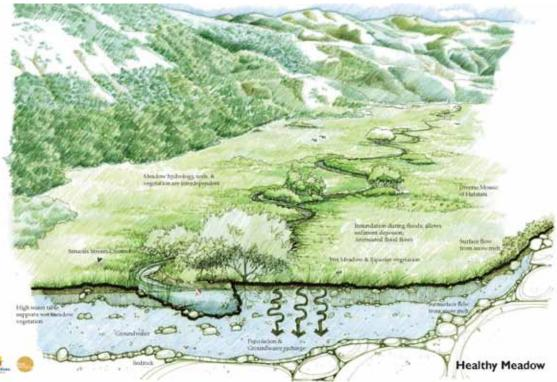
In the wet season, water moves easily out of the stream channel and onto the floodplain where it slows and disperses over a large area. In the process, particulate matter and pollutants are filtered out before they reach the river. This dispersal can also help to reduce flooding downstream during heavy rains.

The easy movement between stream and

floodplain is critical. As a stream channel deepens through erosion, it can carry more water without overflowing onto the floodplain, eventually losing the connection altogether. Once a gully develops, it acts much like a drain, speeding water and sediment downstream. The rapid loss of water lowers the water table, the meadow becomes drier, and the plant community changes with major impacts to wildlife.

Meadow vegetation plays its role in a healthy meadow. Dense plant cover helps slow water to increase infiltration. The roots hold the soil against erosion. These shallow-rooted plants tap into the high water table, but if the water table drops they cannot survive. Then plants with longer roots and those adapted to drier conditions can take over. Conifers may begin to grow into the meadow, which may eventually become a forest.

California has more than 10,000 meadows totalling about 300,000 acres, mostly located in the Sierra Nevada and Cascade mountains. These meadows have various ownerships—public and private—with multiple management objectives.



A meadow in its healthy natural state has sinuous channels that easily overflow the banks during periods of high flow. The creek and its riparian vegetation support fish, birds, amphibians, reptiles, and invertebrates. Meadow vegetation and soil allow high levels of water infiltration which recharges the groundwater and releases water to streams in the drier months. Illustration courtesy American Rivers.

Moreover, no two meadows are alike. Each has its own size and shape, soil characteristics, underlying rock, depth, slope, etc. Restoration decisions must take all of these factors into account, as well as land use history.

About 40–60% of Sierra Nevada meadows are considered degraded (*see illustration below*). Much of this is legacy damage from past land use, including road building, overgrazing, railroad construction, mining, poor logging practices, channelization, fire suppression, and recreational use. Introduction of nonnative plants and animals, development pressure due to an increasing population, and changes in climate present new and ongoing threats.

Although current land managers are more aware of the activities that cause meadow degradation, the legacy effects from earlier practices are still with us. Once a stream becomes entrenched, the meadow cannot heal itself, at least on the scale of a human lifetime, so restoration becomes necessary and, given its many benefits, worth the cost and effort.

The goal of meadow restoration is to restore the hydrologic, geomorphic, and ecological functions of degraded meadows. This doesn't change the amount of water in the system, simply its distribution and timing, which affects its availability to plants, animals, and people.

Meadow restoration is still an emerging science and involves a lot of trial and error. Many questions remain and numerous studies are currently underway to help us better understand these intricate systems.

The importance of water cannot be overstated. While California forests produce a variety of valuable products, including timber, fish, wildlife, livestock, recreation, and more, the economic value of water equals or exceeds that of any other forest resource.

Meadows are a form of groundwater banking. They store water in the soil, vegetation, streams, and underground aquifers. This will become increasingly critical as the climate warms and less water is stored in the winter snowpack.

Luckily, meadows appear to respond quickly to restoration efforts. And, once restored, maintenance costs are low. Other benefits that come from restoration, such as wildlife values and beauty, are priceless.

## Meadow Restoration Lingo

As you delve into meadow restoration you'll learn some interesting and useful new words.

**alluvial**—fine-grained soil deposited by water.

entrenched—incised; cut
into the plain.

**fluvial**—relating to a river or stream.

**geomorphology** study of the nature and evolution of landforms.


**gully**—a deep ditch or channel cut in the earth by running water.

hydrology—study of the properties, distribution, and effects of water on the earth's surface, in the soil and underlying rocks, and in the atmosphere.

remnant channels—
portions of the historic
stream channel that
carried water in a
meadow.

**riparian**—relating to or located on the banks of a river or stream.

xeric—characterized by, or adapted to, an extremely dry habitat.



A degraded meadow loses many of its ecological functions. The stream becomes incised and disconnected from the floodplain so water runs down the channel quickly with erosive force, carrying sediment downstream. The lowered water table can no longer support riparian vegetation—xeric species with longer taproots predominate and conifers encroach. Meadow-dependant species can no longer survive. The entire ecosystem changes with profound effects to wildlife and downstream users. Illustration courtesy American Rivers.

# Pond and plug at Big Bear Flat Meadow: the story of a successful meadow restoration

The toolbox of meadow restoration techniques continues to grow. Pond and plug is a relatively new method that uses local fill material to plug the gully and reconnect the stream channel with its floodplain. This method is becoming increasingly popular because it is relatively inexpensive and has demonstrated great success.

popular because it is relatively inexpensive and has demonstrated great success.

(above) The stream channel was entrenched and oversized, 15 to 20 feet in places, and disconnected from its floodplain. The gully could carry a 50-year flood event so overflow was unlikely. This resulted in increased sediment loads downstream.

(right) After construction the gully became a pond.

Photos: Todd Sloat (unless otherwise noted)

The Upper Big Bear Flat Meadow restoration project was initiated by the Fall River Resource Conservation District (RCD) in Shasta County. The RCD had concerns about sediment going into the Fall River and, after a watershed assessment, identified six meadows to be restored as a step toward addressing that problem.

Upper Big Bear Flat is a privately owned meadow that became entrenched in the 1950s, causing the stream channel to become disconnected from the floodplain. With a gully 15 to 20 feet deep in places, water didn't overflow

onto the floodplain; it was carried quickly downstream causing the meadow to dry out. Conifers encroached and the meadow eventually became a forest.

To restore the meadow, the RCD chose to use the pond and plug method. This involves excavating near the stream, which creates ponds, and filling in the gully with that material, which becomes the plug. This is much more economical than transporting fill material from farther away—a major benefit of this technique.

In preparation for the project, grazing was suspended from Upper Big Bear Flat Meadow for three years and permits readied. Permitting turned out to be a major effort. Two separate permit processes were required: a Timber Harvest Plan (THP) to remove the 60 acres of lodgepoles and California Environmental Quality Act (CEQA) to fill the gully.





In some areas, channel dimensions were reduced by adding cobble to the riffles to raise the base elevation of the creek. Trees and rock were placed along the outward bends to stabilize the banks.



The restored meadow has responded beautifully with lush riparian vegetation.

The permitting process was complicated because the Forest Practice Rules don't address stream channel restoration. This project helped clarify the issue, and the Rules on aspen and meadow restoration are expected to be updated in January.

With permits finally in hand, the landowner and RCD were ready to go into action when funding became available.

The work took three months. Scrapers and excavators were used to dig the ponds and plug the gully. A new stream channel was created that redirected the creek into remnant channels.

The meadow has responded beautifully and the project achieved its goals: the stream was reconnected to the floodplain, erosion and sediment reduced, water quality improved, and there is an increase in forage and meadow plants. When the meadow is stabilized, cows will be



Slash was left atop the plug to help dissipate water energy and protect the plug until native vegetation becomes established. Photo: L. Litman

reintroduced to graze.

Engineering a meadow restoration project is a complex undertaking. It requires technical understanding of meadow geomorphology, hydrology, ecology, engineering, and more. And then, after all the work is done, the planners must sit back and wait patiently to see how nature responds to the restoration. Hopefully, the meadow will function as predicted.

Most of the dozens of pond and plug projects have been successful, but there have been a few failures, usually due to design flaws.

Despite the success of pond and plug a few areas of concern remain. One is the effect of the new ponds, which, although they provide excellent wildlife habitat, are not natural features on the environment. Also, there have been complaints that pond and plug projects do not adequately consider fishery needs. Finally, meadow restoration can change the timing of water flows to downstream users, potentially leading to water rights conflicts. All these issues need further study.

Overall, however, pond and plug has proven to be beneficial to both the landowner and downstream water users. The landowner gets more forage that lasts later in the season, an abundance and diversity of wildlife, potential increase in property values, and a beautiful meadow. The benefits to people downstream include improved water quality and quantity, decreased sediment, attenuated floods, and other invaluable ecosystem services.

—Many thanks to Todd Sloat for patiently answering endless questions for this article.

## Who to contact?

allows sediment to be filtered out, and aids in infiltration into the ground.

Meadow restoration is a major project that requires a lot of technical expertise. Depending on where your meadow is located, you may want to talk to your local RCD or NRCS office. In Plumas County, the Coordinated Resource Management (CRM) group has a lot of experience with pond and plug projects. Pond and plug has recently been approved for EQIP funding in certain circumstances.

## Fire returns to Van Vleck Meadow



Fire was introduced carefully by a trained fire team. The fire burned with low intensity in most areas, but there were also areas of moderate (at right) and high intensity.

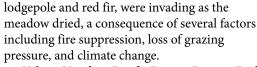
Photos: Valerie Hendon

The fire created a mosaic burn pattern with about 50% fuel consumption.

The Van Vleck meadow was burned in 2009. After the fire, groundcover increased 30 percent, diversity exploded, and the air buzzed with insect life. Numerous studies are underway to document the results of this model burn.

When the Forest Service took control of the Van Vleck property in 1997 through a land exchange, they made the decision to actively maintain the 700-acre meadow. They began cutting conifers immediately, but it took many years before a prescribed burn could be implemented.

Something had to be done. There was a very real danger that the meadow could be gone within two generations. Conifers, especially



Valerie Hendon, Pacific Ranger District Fuels Specialist, advocated strongly for using fire to restore the ecosystem. "We dug a pit 3 meters deep and it was layered with charcoal," she noted.

Frequent fire is the historical condition for Sierran meadows, largely due to thousands of years of fire management by Native Americans. Studies of the soil and trees show that this meadow burned approximately every 10–15 years in pre-European times, a practice that was continued by early ranchers to provide fresh forage for their animals in the summer.

The natural fire return interval, without human intervention, is a stand-replacing fire in the surrounding red fir forest on the order of every 75 years, and no fire in the wet meadow. After fire suppression began in the 1920s, the ecosystem returned to this fire regime.

Since most meadow plants were adapted to more frequent fires, the lack of fire caused major changes to the ecosystem. Fire resets the successional clock; it takes out decadent trees, provides better forage for deer, removes conifer





seedlings, and opens up areas for recolonization.

However, scientific data about meadow burning is scarce and not all agreed that a prescribed burn was a good solution to the problem at Van Vleck. There were concerns about possible adverse effects on sensitive species and invasion by nonnative species.

So the Van Vleck prescribed burn became an experimental study to learn about the effects of fire on a mountain meadow.

"We had lots of hypotheses going into the fire," says Valerie, "but the results were well beyond our expectations."

The burn was done at the driest time of year at the driest time of day to get a fast-moving fire that didn't linger. The objectives were to consume conifer seedlings, reduce decadent brush, and stimulate dormant forbs and grass seeds, while protecting woody species such as willows.

The fire was a wonder in itself. While carefully controlled, it traveled with a mind of its own. The fire avoided certain plants, like sedges, but some very wet areas mysteriously burned. Most of the burn was of low intensity, but there were also areas of moderate and high intensity. At the end of the day, "the mosaics were just crazy."

In all, 168 acres were burned. After the fire, vegetation filled in and diversity increased. Grass in the burned area grew half a foot taller than areas that didn't burn; waves of vegetation

are evident where water flowed and pushed nutrients. There were many surprises about what came back; 171 species have been identified in the area, including two new species since the fire.

What the fire didn't do is get rid of conifer seedlings. Fortunately, loppers can take care of that oversight.

This project was supported by a grant from the California Deer Association because meadows are so important to deer. Some of the most important browse plants reseed or sprout following fire. Fire increases nutrients availability for these plants and improves the quality of meadows for fawning. In addition, regular fires prevent the build-up of fuels that can result in intense large wildfires that can harm the meadow value for deer and other wildlife.

The next step for the Van Vleck meadow is to remove the berm and culvert that created a pond for cattle. The Forest Service also plans to remove a rock road that bisects the meadow. There is discussion about introducing beavers, which create dams that increase flooding in the meadow. Most importantly, the meadow will be burned no less than every 10 years.

Two years later the meadow has filled in with a high species diversity and two new species have been found here. Note that many conifer seedlings survived the fire.

Photos this page: L. Litman

## Mountain meadows: hotspots of biological diversity

While mountain meadows cover only a small percentage of land in California, they are of major importance to wildlife.

Mountain meadows have a number of attributes needed by wildlife. They provide water



Only about 300–400 willow flycatchers live in the Sierra Nevada range. This insectivorous bird needs willow thickets, found in wet meadows, to breed.

Photo: Dave Menke/USFWS

and shade through much of the dry season, reduce stream temperatures, create high plant productivity and insect availability, and offer special vegetation features like willow thickets and patches of alder and aspen. Plant diversity in meadows is extremely high and includes a number of rare species found only in this habitat.

Meadows can be considered oases of special habitat. These oases are often linked by riparian corridors,

which allow animals to move from one meadow to another for breeding and dispersal.

Amphibians rely on meadows because they remain wet throughout the year. Degraded meadows dry out earlier in the season, sometimes before tadpoles are fully developed into frogs. Nonnative species, like bullfrogs, are another major threat to native amphibians.

Meadows are considered the single most important habitat in the Sierra Nevada for birds, which use meadows for foraging and breeding. Four meadow species now have special status



Meadow restoration decreases water temperature between 2–5° C, an improvement that could make all the difference to Lahontan cutthroat trout.

Photo: USFWS

in California: Sandhill Crane, Great Gray Owl, Willow Flycatcher, and the Yellow Warbler.

The most important characteristics of meadows to birds seem to be the dense



The mountain yellow-legged frog has disappeared from 92% of its historic range. This species may benefit from the new fish-free habitat created by pond and plug projects.

Photo: Rick Kuyper

patches of willows and alders, tall lush herbaceous vegetation, a large area-to-perimeter ratio, and soil moisture or standing water.

Deer use meadows for forage and fawning. Other mammals, such as voles, mice, gophers, and squirrels, are tasty prey for larger mammals such as weasels, pine martens, fishers, foxes, coyotes, and bobcats, not to mention raptors like owls and hawks.

Nine species of native fish require meadow habitat. Restoration can turn intermittent streams into year-round streams to improve fish habitat. The temperatures of restored meadows are lower by 3–5° C, which is vitally important to fish that require cool water. Fish expected to benefit from meadow restoration include natives such as the Eagle Lake rainbow trout, Lahontan cutthroat trout, McCloud River redband trout, and both the California and Little Kern golden trout.

And then there are the insects. Visit a healthy meadow in the summer and you'll hear the air abuzz with insect sounds (including the unsoothing whine of mosquitoes). Dragonflies soar around looking for prey while other insects are busy with their jobs: pollinating flowers, feeding predators like flycatchers and western tanagers, aerating the soil, and all the other critical services that insects do.

For the large number of plant and animal species that rely on this special habitat, meadow restoration provides life-giving benefits. It is another major benefit of restoration.

## Courses and funding opportunities for landowners

This is a good time to be a forest landowner. There are numerous workshops and webinars about important topics in forest stewardship, assistance to help you create a forest management plan, and cost-share money so you can implement your objectives on the ground.

## Cost share for forest projects and a new plan outline

We want to remind you that there is a lot of money available right now for forest improvement projects. This includes creating a forest management plan, fuels reduction and fuel breaks, restoration, road work, pre-commercial treatments, and other management activities.

In order to receive funding you will need a management plan. A new one-size-fits-all management plan has been developed that will qualify for CFIP, EQIP, and other cost-share programs. Besides being a requirement for cost-share funds, the new plan outline is designed to help landowners learn about their land and clearly define their forest management goals and objectives.

You can find out more about these programs by contacting your local Forestry Assistant Specialist; go to http://www.fire.ca.gov/resource\_mgt/downloads/ForestAdvisorList.pdf or call your local CAL FIRE unit.

## **Forest Stewardship Webinars**

October 19, 2011 10:00 am-noon Forest Landownership in California

October 26, 2011 10:00 am-noon Forest Ecology and Disturbance

November 2, 2011 10:00 am-noon Watersheds, Wildlife and Weeds

November 9, 2011 am-noon Managing Your Forest

November 16, 2011 am-noon Managing Forests for Carbon, Ecosystem Services, and Climate Change

November 30. 2011 am-noon Financial Aspects of Forestland Management

December 7, 2011 am-noon Forest Succession Planning

Free registration and details at http://ucanr.org/stewardshipwebinar

### Ties to the Land: learn succession planning

Forest landowners and their families are invited to learn simple techniques to help you pass your land and legacy on to the next generation. Succession planning is more than just having a will or an estate plan; those legal tools will only ensure that your heirs inherit the property,



Photo © Herb Bun

but not that they will carry out the vision for it or even want to keep it. Besides passing on the land, succession planning helps you and your family ensure that your values and plans are part of your current land management plans. The Ties to the Land workshops are designed to give you a firm understanding of the succession planning process and the tools to get started.

- Learn the steps to succession planning
- Clarify your values and goals for your family forest or ranch
- Take home tools to determine your heirs' interests
- Gain knowledge of legal and other business considerations
- Understand the financial impacts of transfer across generations

Each workshop will be presented in two parts, one in the fall before the holidays, when families often come together, and another in early winter, which will focus on financial and legal approaches and tools.

Multiple members of the same family are encouraged to attend. Even if you do not all live in the same location, you can attend the workshop location nearest to you, as the curriculum will be the same for all.

Registration is required. Cost is \$25 per family. A workbook and DVD will be provided. For more information call your local Extension Office or 510-643-5429, or visit http://ucanr.org/tiestotheland/.

#### **Workshop dates** (first session), from 6–8 pm:

Sonora, Wednesday, October 19 Redding, Tuesday, October 25 Yreka, Wednesday, October 26 Quincy, Thursday, October 27 Ukiah, Tuesday, November 8 Garberville, Wednesday, November 9 Eureka, Thursday, November 10 Berkeley, Tuesday, November 15 Rohnert Park, Wednesday, November 16

## Resources

### **Ask an Expert**

Have a forestry question? Here are a couple of places to go for answers. The Forest Stewardship **Helpline** is staffed by a Registered **Professional Forester** who will be happy to help you track down solutions and answers: 1-800-738-8733 or ncsaf@mcn.org. In addition, the UC **Forestry Research** and Outreach website has an "Ask an Expert" section at http://ucanr. org/sites/forestry/.

### **Special Announcement!**

## **New Forest Stewardship website unveiled!!**

We are pleased and excited to introduce our new Forest Steward website at <a href="http://ceres.ca.gov/foreststeward">http://ceres.ca.gov/foreststeward</a>. The simple easy-to-use layout hides the fact that this website is chock full of information.

The major sections include:

- Topics—these are major topics in forest management including fire and fuels, generational succession, wildlife, silviculture, and much more. Each page has an overview of the subject with links on the right to a greater depth of information. This section will continue to expand and we welcome suggestions for topics.
- Newsletter—every *Forestland Steward* issue since 1996 is included here in pdf format. In the right-hand column there is a listing of the articles in each issue (whew!).
- Treenotes—these are short papers that cover the major forest pests and other health issues. The latest Treenote is on the Goldspotted Oak Borer, an up-and-coming pest of concern in



southern California oak woodlands.

• Landowner Assistance—this section will help you find contacts for technical assistance with links to the financial assistance programs available to forest landowners.

Drop by the website and look around. We welcome your comments and suggestions.

# **Technical Assistance**

Many agencies
are available to
provide technical
assistance,
referrals,
information,
education, land
management
plan assistance,
and advice.

#### **California Stewardship Helpline**

1-800-738-TREE; ncsaf@mcn.org

#### **California Dept of Forestry & Fire Protection**

Forest Landowner Assistance Programs Jeffrey Calvert; jeff.calvert@fire.ca.gov

#### **Forestry Assistance Specialists**

Guy Anderson (Mariposa/Madera/Merced) 209-966-3622 x218

Jan Bray (Calaveras) 209-754-3831

Herb Bunt (Glenn, Shasta, Tehama, Trinity, Redding) 530-224-1420

Jill Butler (Santa Rosa) 707-576-2935

Ed Crans (Placer/Yuba/Nevada)

530-889-0111 x128

Damon Denman (Siskiyou) 530-842-3516

Adam Frese (Tuolumne) 209-532-7429 x109

Ivan Houser (Lassen) 530-257-4171

Mary Huggins (S. Lake Tahoe) 530-541-1989

Ken Kendrick (Butte) 530-872-6334

Al Klem (Plumas) 530-283-1792

Patrick McDaniel (El Dorado) 530-647-5288

Jonathan Pangburn (San Benito/Monterey)

831-333-2600

Alan Peters (San Luis Obispo) 805-543-4244 Jim Robbins (Fortuna) 707-726-1258 Tom Sandelin (Fresno/King) 559-243-4136 Tom Tinsley and/or Patrick McDaniel (Amador) 530-647-5200

#### California Association of RCDs

916-447-7237; staff@carcd.org

#### California Dept of Fish & Game

Tina Bartlett

916-653-9834; tbartlett@dfg.ca.gov

#### **U.C. Cooperative Extension Forest Advisors**

Mike De Lasaux, Plumas-Sierra Counties 530-283-6125; mjdelasaux@ucdavis.edu

Greg Giusti, Mendocino-Lake Counties 707-463-4495; gagiusti@ucdavis.edu

Susie Kocher, El Dorado County 530-542-2571; sdkocher@ucdavis.edu

Rick Standiford, Specialist

510-643-5428; standifo@berkeley.edu

Bill Stewart, Specialist

510-643-3130, billstewart@berkeley.edu

Yana Valachovic, Humboldt-Del Norte Counties 707-445-7351; yvala@ucdavis.edu

#### **USDA Forest Service**

707-562-8875

## Calendar

#### October 19, 26; Nov 2, 9, 16, 30; Dec 7

Webinar: Forest Stewardship for Landowners—

7 **sessions** (*see page 9*) **Location:** online

Contact: Richard Harris, 707-678-3504, rrharris2464@

sbcglobal.net

Website: http://ucanr.org/stewardshipwebinar

#### October 19

Ties to the Land Workshop

Location: Sonora

Contact: Susie Kocher, 530-542-2571, sdkocher@

ucdavis.edu

Website: http://ucanr.org/tiestotheland

#### October 20

Webinar: Resilient Forests with Scott Stephens

Location: online

Contact: Tim Kline, 510-642-4934, tkline@berkeley.edu Website: http://ucanr.org/sites/forestry/Events/

#### October 25

Ties to the Land Workshop

Location: Redding, CA

Contact: your local Extension office/510-643-5429

Website: http://ucanr.org/tiestotheland

#### October 25

**CLFA Fall Workshop: CA's Forest Product Markets** 

Location: Anderson, CA

Sponsor: California Licensed Foresters Association

Contact: 707-964-4815; clfa@volcano.net

Website: http://www.clfa.org

#### October 26

Ties to the Land Workshop

Location: Yreka, CA

Contact: your local Extension office/510-643-5429

Website: http://ucanr.org/tiestotheland

#### October 27

Ties to the Land Workshop

Location: Quincy, CA

Contact: your local Extension office/510-643-5429

Website: http://ucanr.org/tiestotheland

#### October 27

**SNAMP Annual Meeting** 

Location: 2800 Cottage Way, Sacramento Contact: Kim Ingram, kcingram@ucdavis.edu Website: http://snamp.cnr.berkeley.edu/events Notes: Register through website; can also participate through a web conference (see website for details).

#### October 27

Webinar: Resilient Forests with Malcolm North

Location: online

Contact: 510-642-4934, tkline@berkeley.edu Website: http://ucanr.org/sites/forestry/Events/

#### **November 9**

California Board of Forestry Meeting

**Location:** Sacramento **Contact:** 916-653-8007

Website: http://www.bof.fire.ca.gov/

#### **November 9**

Ties to the Land Workshop

**Location:** Garberville, CA

Contact: your local Extension office/510-643-5429

Website: http://ucanr.org/tiestotheland

#### **November 10**

Ties to the Land Workshop

Location: Eureka, CA

Contact: your local Extension office/510-643-5429

Website: http://ucanr.org/tiestotheland

#### **November 15**

Ties to the Land Workshop

Location: Berkely, CA

Contact: your local Extension office/510-643-5429

Website: http://ucanr.org/tiestotheland

#### **November 16**

Ties to the Land Workshop

Location: Rohnert Park, CA

Contact: your local Extension office/510-643-5429

Website: http://ucanr.org/tiestotheland

#### **December 7**

California Board of Forestry Meeting

Location: Sacramento Contact: 916-653-8007

Website: http://www.bof.fire.ca.gov/

## Get the e-version with live links

Sign up for the e-version of Forestland Steward... it has live links! Plus, you'll see the newsletter weeks before the hard copy comes back from the printer. Send a note to llitman@pacbell.net and specify whether you want to receive the e-version only, or get both electronic and paper versions.

Check the calendar on our website for the most up-to-date information on events. http://ceres.ca.gov/foreststeward/calendar. html

How can Forestland Steward newsletter serve you?
Comments / Suggestions:
☐ Add me to the mailing list / ☐ Change my address:
Name
Organization
Address
City, Zip Phone
email
To save on printing costs and paper, we encourage you to get the e-version o Forestland Steward. Check here for an email copy instead of a hard copy.
Fill out this box and send it to CAL FIRE, Forestry Assistance, P.O. Box 944246, Sacramento, CA 94244-2460. Fax: (916) 653-8957; email: jeff.calvert@fire.ca.gov For address changes, please send this box or contact Jeff Calvert via e-mail, standard mail or fax. be sure to reference Forestland Staverd pourletter.

NOTE: For address updates or to make comments or suggestions about this newsletter, please contact jeff.calvert@fire.ca.gov. A limited number of extra printed copies may be available. Please send your shipping information and the number of copies you would like to jeff.calvert@fire.ca.gov or mail your request directly.

CAL FIRE & Placer County RCD Forest Stewardship Program c/o P.O. Box 162644 Sacramento, CA 95816

**ADDRESS SERVICE REQUESTED** 

PRESORTED STANDARD U.S. POSTAGE

> PAID PSB 92799

## Chris Zimny ready for challenges of forestry assistance

Chris Zimny is the new
Deputy Chief in charge of Forestry
Assistance at CAL FIRE. That puts
him in the thick of many of the
most important programs to forest
landowners: State Forests, Urban
Forestry, Pest Management, and
Forestry Assistance Programs such
as Forest Legacy, Forest Stewardship,
and the California Forest
Improvement Program (CFIP).

Chris comes into his new position at a time when environmental and financial challenges abound.

On the environmental front there are new forest pests, like the Goldspotted Oak Borer in Southern California, along with the continuing efforts to reduce wildfire by managing vegetation and address the spread of Sudden Oak Death. On the financial front, the long-term outlook remains challenging. Ongoing state budget reductions and expiring bond funding will have significant impacts on forestry assistance programs. Exacerbating these challenges, CAL FIRE expects a high staff turnover due to retirements, with an accompanying loss of institutional memory and knowledge.

But Chris remains upbeat, especially because of the many positive things going on in forestry assistance. The next couple of years will provide landowners significant opportunities for



Meet Chris Zimny.

state bond and federal grants from Propositions 40 and 84. This will allow them to develop small landowner management plans and accomplish many of the forest improvement and fuels reduction projects needed to make California forests healthier.

Chris' current job is at CAL FIRE Headquarters in Sacramento, but his credentials include 20 years in the field. One of the perks of the new position is the opportunity to spend time out

in the field again.

Career highlights include eight years with CAL FIRE as the Regulations Coordinator for the Board of Forestry and Fire Protection, three years as Project Leader for the CAL FIRE Forest and Rangeland 2003 Assessment, and over 18 years with the USDA Forest Service in the central Sierras focusing on large scale forest management projects, fire prevention, and wildfire operations. Chris is a Registered Professional Forester, has a MBA from California State University Stanislaus, and a BS in Forest Engineering from Oregon State University.

Chris is pleased to be back on the landowner assistance side. "In this new job I can support people's needs and be closer to the forest again."